Pennsylvania - Highway Program (Status: TIP)

Chester

MPMS# 14134 West Bridge Street Bridge Over Amtrak

LIMITS: Over Amtrak Est Let Date: 7/25/2024

IMPROVEMENT Bridge Repair/Replacement NHPP:

MUNICIPALITIES: Parkesburg Borough FC: AQ Code:S19

PLAN CENTER: Rural Center IPD: 16

PROJECT MANAGER: TSS/Gannett/A. Harper CMP: Not SOV Capacity Adding CMP Subcorridor(s): 7E

The existing bridge on West Bridge Street in the Borough of Parkesburg, which is in poor condition and functionally obsolete, will be replaced. The structural deterioration advanced to the point that the bridge was no longer able to safely carry vehicular loads. The bridge was closed to traffic in 1994. In addition to the vehicular restriction, both sidewalks are restricted from use due to the severe deterioration of the wooden deck. The existing roadway width of 5.8 meters (19.0 ft) contains two travel lanes and no shoulders. This bridge will be replaced with a two-lane bridge with minimal shoulders and sidewalks on both sides. The bicycle and pedestrian checklists have been incorporated into the project.

					•	TIP Progr	am Yea	rs (\$ 000	0)				
<u>Phase</u>	<u>Fund</u>	FY2025	FY2026	FY2027	FY2028	FY2029	FY2030	FY2031	FY2032	FY2033	FY2034	FY2035	FY2036
FD	BOF	416											
FD	183	78											
FD	LOC	26											
CON	BOF		1,132										
CON	183		212										
CON	LOC		72										
CON	BOF			970									
CON	183			182									
CON	LOC			61									
CON	BOF				1,940								
CON	183				364								
CON	LOC				122								
CON	BOF					1,940							
CON	183					364							
CON	LOC					122							
CON	BOF						808						
CON	183						152						
CON	LOC						50						
		520	1,416	1,213	2,426	2,426	1,010	0	0	0	0	0	0
		Total FY	2025-2028	5,	575	Total FY2	2029-2032	3,	436	Total FY	2033-2036	;	0

Pennsylvania - Highway Program (Status: TIP)

Chester

MPMS# 14532 US 30, Coatesville Downingtown Bypass Reconstruction Design SR:0030

LIMITS: PA 10 to Exton Bypass/Quarry Road

No Let Date

IMPROVEMENT Roadway Rehabilitation

NHPP: Y

MRPID:48

MUNICIPALITIES: Caln Township; Coatesville City; Downingtown Borough; East Caln To FC:

AQ Code:2045M

PLAN CENTER: IPD: 18

PROJECT MANAGER: TSS/S. Fellin CMP: Major SOV Capacity CMP Subcorridor(s): 7E, 7F

This project serves as the preliminary design phase of a project to reconstruct approximately 14 miles of mainline pavement; potential addition of through lanes and operational improvements as required by traffic analysis for the eastern section; reconstruction and widening of the mainline shoulders; replacement and widening of mainline bridge superstructures; construction of new ramps (to complete partial interchanges at Airport Road); reconstruction, realignment, and lengthening of all on and off ramps (to provide storage length for traffic signals and ramp metering); reconstruction of arterial overpasses; installation of ITS elements (dynamic message signs, closed circuit television, incident detection, and ramp meters); and minor improvements to parallel arterial routes (to be determined) to improve safety, reduce congestion, and upgrade deteriorating infrastructure. This project is for preliminary design only; final design, utility, right of way, and construction phases are identified in MPMS #87781 (Eastern section) and MPMS #84884 (Western section; 2013 estimated cost is \$250 million). Additional study work will be undertaken under this MPMS # to determine the appropriate approach to address new capacity and operational needs of the eastern section, as well as the western section as needed. The full length of the corridor is located in West Sadsbury Township, Sadsbury Township, Valley Township, Coatesville City, West Caln Township, Caln Township, East Caln Township, and Downingtown Borough.

Earmarks--SAFETEA DEMO #3172, PA ID# 504 - \$0 remaining; PA ID #146- \$0 remaining. The overall corridor construction cost estimate is \$784 million.

					,	TIP Progr	am Yea	rs (\$ 000	0)				
<u>Phase</u>	<u>Fund</u>	FY2025	FY2026	FY2027	FY2028	FY2029	FY2030	FY2031	FY2032	FY2033	FY2034	FY2035	FY2036
PE	STU	2,000											
PE	NHPP		5,029										
PE	STU			2,116									
PE	NHPP			1,084									
PE	NHPP				2,771								
PE	STU					5,000							
		2,000	5,029	3,200	2,771	5,000	0	0	0	0	0	0	0
		Total FY2	2025-2028	13,0	000	Total FY2	2029-2032	5,0	000	Total FY	2033-2036	;	0

Pennsylvania - Highway Program (Status: TIP)

Chester

MPMS# 14580 US 1 Expressway Reconstruction: PA 472 to PA 896 SR:0001

LIMITS: PA 472 to PA 896 Est Let Date: 7/24/2025

IMPROVEMENT Roadway Rehabilitation

NHPP: Y

MRPID:3

MUNICIPALITIES: East Nottingham Township; Lower Oxford Township; Oxford Borough; FC: 2; 6; 8; 9; 12; 16; 17; 19

PLAN CENTER: Rural Center IPD: 22

PROJECT MANAGER: EE/M. Holva CMP: Not SOV Capacity Adding CMP Subcorridor(s): 5A

The project consists of pavement rehabilitation and reconstruction; guiderail upgrades; vertical and lateral clearance compliance corrections of overhead structures; and interchange improvements such as length of acceleration and deceleration lanes and loop ramp radii. Interchanges included in the work are at PA 472, PA 10 and PA 896. See also MPMS #14581, #113307, and #113312.

						TIP Progr	am Yea	rs (\$ 000	0)				
<u>Phase</u>	<u>Fund</u>	FY2025	FY2026	FY2027	FY2028	FY2029	FY2030	FY2031	FY2032	FY2033	FY2034	FY2035	FY2036
ROW	STU	2,701											
UTL	STU*	546											
CON	STU		799										
CON	NHPP		1,632										
CON	581		608										
CON	STU			3,431									
CON	581			858									
CON	STU				3,431								
CON	581				858								
CON	STU					10,757							
CON	581					2,689							
CON	BOF						2,000						
CON	STU						3,431						
CON	581						1,358						
CON	STU							6,105					
CON	581							1,526					
CON	STU								12,431				
CON	581								3,108				
CON	STU									12,431			
CON	581									3,108			
CON	STU										13,431		
CON	581										3,358		
CON	STU											10,431	
CON	581											2,608	
CON	STU												12,431
CON	581												3,108
		3,247	3,039	4,289	4,289	13,446	6,789	7,631	15,539	15,539	16,789	13,039	15,539
		Total FY2	2025-2028	14,8	864	Total FY2	2029-2032	43,4	405	Total FY	2033-2036	60,9	906
					'					· ·			'

CMP Subcorridor(s): 5A

DVRPC FY2025-2028 TIP for PA

Pennsylvania - Highway Program (Status: TIP)

Chester

PROJECT MANAGER: EE/M. Holva

MPMS# 14581 US 1 Expressway Reconstruction: PA 896 to PA 41 SR:0001

LIMITS: PA 896 to PA 41 Est Let Date: 1/14/2027

IMPROVEMENT Roadway Rehabilitation

NHPP: Y

MRPID:3

MUNICIPALITIES: East Marlborough Township; Kennett Township; London Grove Town FC: 6; 12; 14; 16; AQ Code:S10 17; 19

PLAN CENTER: IPD: 22

The project consists of pavement rehabilitation and reconstruction; guiderall upgrades; vertical and lateral clearance compliance corrections

CMP: Minor SOV Capacity

of overhead structures; and interchange improvements such as length of acceleration and deceleration lanes and loop ramp radii. Interchanges included in the work are at PA 796, PA 841 and PA 41. See also MPMS #14580, #113307, and #113312.

					•	TIP Progr	am Yea	rs (\$ 000	0)				
<u>Phase</u>	<u>Fund</u>	FY2025	FY2026	FY2027	FY2028	FY2029	FY2030	FY2031	FY2032	FY2033	FY2034	FY2035	FY2036
FD	NHPP	5,628											
FD	581	1,407											
ROW	STU	1,521											
UTL	STU				277								
UTL	581				69								
CON	SPK-NHPF				15,000								
CON	581				3,750								
CON	SPK-NHPF					15,000							
CON	581					3,750							
CON	BOF						1,000						
CON	NHPP						4,867						
CON	581						1,467						
CON	NHPP							15,492					
CON	581							3,873					
CON	NHPP								3,654				
CON	STU								12,213				
CON	581								3,966				
CON	NHPP									15,867			
CON	581									3,966			
CON	NHPP										10,375		
CON	581										2,594		
		8,556	0	0	19,096	18,750	7,334	19,365	19,833	19,833	12,969	0	0
		Total FY2	2025-2028	27,6	652	Total FY2	2029-2032	65,2	282	Total FY	2033-2036	32,8	802

IPD:

DVRPC FY2025-2028 TIP for PA

Pennsylvania - Highway Program (Status: TIP)

Chester

MPMS# 14652 Dutton Mill over Ridley Creek (CB #157)

LIMITS: East Goshen Township No Let Date

IMPROVEMENT Bridge Repair/Replacement

MUNICIPALITIES: East Goshen Township FC: AQ Code:S19

NHPP:

PLAN CENTER:

PROJECT MANAGER: TSS/Gannett/A. Harper CMP: Not SOV Capacity Adding

This project involves rehabilitating or replacing the Bridge at Dutton Mill over Ridley Creek in East Goshen Township (CB #157).

A final alternative for bridge rehabilitation or replacement is determined upon federal National Environmental Policy Act (NEPA) or state Categorical Exclusion clearance.

						TIP Progi	ram Yea	rs (\$ 000	0)				
<u>Phase</u>	<u>Fund</u>	FY2025	FY2026	FY2027	FY2028	FY2029	FY2030	FY2031	FY2032	FY2033	FY2034	FY2035	FY2036
FD	183	656											
ROW	183		56										
UTL	183					61							
CON	BRIP						4,687						
		656	56	0	0	61	4,687	0	0	0	0	0	0
		Total FY2	2025-2028	-	712	Total FY	2029-2032	4,7	748	Total FY	2033-2036	6	0

Pennsylvania - Highway Program (Status: TIP)

Chester

MPMS# 14698 US 422, Reconstruction (M2B) SR:0422

Est Let Date: 4/10/2025 LIMITS: East of Schuylkill River to East of Hanover Street

NHPP: Y **IMPROVEMENT** Roadway Rehabilitation MRPID:2

FC: **MUNICIPALITIES:** North Coventry Township AQ Code:S10 PLAN CENTER:

IPD: 15

PROJECT MANAGER: TSS/M. Fausto **CMP**: Minor SOV Capacity CMP Subcorridor(s): 9A

Reconstruction of approximately 1.5 miles of expressway including three (3) bridges carrying SR 0422 over Laurelwood Road, SR 0100 (32.8 Sufficiency Rating), and Hanover Street. Acceleration and deceleration lane lengths along US 0422 will be increased to meet current design standards as well as increased shoulder widths will be provided meeting current design standards and US 0422 typical section. SR 0422 will be reconstructed with a 9 foot left shoulder, 2-12 foot lanes, and a 12 foot right shoulder in each direction of travel. A concrete glare screen will be provided for physical separation between eastbound and westbound traffic. Also see MPMS #s 16738, 64220, 64222, 84308, and 66986

					,	TIP Prog	ram Yea	rs (\$ 000	0)				
<u>Phase</u>	<u>Fund</u>	FY2025	FY2026	FY2027	FY2028	FY2029	FY2030	FY2031	FY2032	FY2033	FY2034	FY2035	FY2036
ROW	NHPP	2,122											
ROW	581	530											
UTL	NHPP	2,546											
UTL	581	637											
CON	SPK-NHPF	36,000											
CON	581	9,000											
CON	SPK-NHPF		20,000										
CON	581		5,000										
CON	NHPP			17,545									
CON	581			4,386									
CON	NHPP				17,545								
CON	581				4,386								
CON	NHPP					8,773							
CON	581					2,193							
CON	NHPP						8,773						
CON	581						2,193						
		50,835	25,000	21,931	21,931	10,966	10,966	0	0	0	0	0	0
		Total FY	2025-2028	119,6	97	Total FY	2029-2032	21,9	32	Total FY	2033-2036		0

Pennsylvania - Highway Program (Status: TIP)

Chester

MPMS# 47979 North Valley Road over Amtrak SR:0030

LIMITS: US 30, Lancaster Avenue/North Valley Road/Central Est Let Date: 7/25/2024

IMPROVEMENT Bridge Repair/Replacement NHPP: Y MRPID:152

MUNICIPALITIES: Tredyffrin Township; Willistown Township FC: 14; 17 AQ Code:S19

PLAN CENTER: Town Center IPD: 19

PROJECT MANAGER: TSS/M. Saintval CMP: Minor SOV Capacity CMP Subcorridor(s): 7D

This project will look to replace the existing bridge on North Valley Road (SR1005) over Amtrak/SEPTA (BMS # 15-1005-0080-1331 adjacent to the Paoli Train Station) with a new bridge across from the intersection of Lancaster Avenue and Darby Road. It is being planned as one element of the Paoli Intermodal Transportation Center, which would upgrade Chester County's most utilized train station which currently serves Amtrak, SEPTA's Paoli/Thorndale Regional Rail Line, as well as various bus routes.

This project also includes the addition of a new access road from Lancaster Ave to the Paoli Station, traffic signal improvements, and a single-lane roundabout at Central Ave & N.Valley Rd.

See MPMS #60574 for transit components of the Paoli Transportation Center. The North Valley Road Bridge is functionally obsolete and has substandard vertical geometry.

						TIP Progr	am Yea	rs (\$ 000))				
<u>Phase</u>	<u>Fund</u>	FY2025	FY2026	FY2027	FY2028	FY2029	FY2030	FY2031	FY2032	FY2033	FY2034	FY2035	FY2036
CON	BRIP			2,416									
CON	185			604									
CON	BRIP				4,416								
CON	185				1,104								
CON	BRIP					6,000							
CON	185					1,500							
CON	STU									3,800			
CON	BRIP									9,627			
CON	185									3,357			
		0	0	3,020	5,520	7,500	0	0	0	16,784	0	0	0
		Total FY2	2025-2028	8,	540	Total FY	2029-2032	7,5	500	Total FY	2033-2036	16,7	784

Pennsylvania - Highway Program (Status: TIP)

Chester MPMS# 57677

Doe Run Road Bridge over Doe Run

LIMITS: Doe Run Road between PA 841 and Wilson Road

No Let Date

IMPROVEMENT Bridge Repair/Replacement

MUNICIPALITIES: West Marlborough Township

NHPP:

FC:

PLAN CENTER:

AQ Code:S19

IPD:

PROJECT MANAGER: S. Hasan CMP:

The project involves the replacement of the Doe Run Road (SR0082) bridge over Doe Run Creek in West Marlborough Township, Chester County.

				-	ΓIP Progr	am Yea	rs (\$ 000	0)				
Phase Fund CON 185	<u>FY2025</u> 1,448	FY2026	FY2027	FY2028	FY2029	FY2030	FY2031	FY2032	FY2033	FY2034	FY2035	FY2036
	1,448 Total FY	0 2025-2028	0	0 148	0 Total FY2	0 2029-2032	0	0	0 Total FY	0 '2033-2036	0	0

Pennsylvania - Highway Program (Status: TIP)

Chester

MPMS# 64220 US 422 Expressway Reconstruction (M03) SR:0422

Est Let Date: 6/24/2027 LIMITS: Keim Street to PA 724 Interchange **IMPROVEMENT** Roadway Rehabilitation NHPP: Y MRPID:2 FC:

12; 16 **MUNICIPALITIES:** North Coventry Township AQ Code:S19 PLAN CENTER:

IPD: 15

PROJECT MANAGER: TSS/M. Fausto CMP: Not SOV Capacity Adding CMP Subcorridor(s): 9A

Reconstruction of approximately one mile of expressway including one bridge carrying SR 0422 over Ramp GH at the SR 0724 Interchange; and one bridge carrying Keim Street over SR 0422. The Keim Street Bridge will provide 16'-6" of vertical clearance with SR 0422. SR 0422 horizontal radii will be increased to meet current design standards including stopping sight distance as well as increased shoulder widths and vertical clearance. SR 0422 will be reconstructed with a 9 foot left shoulder, 2-12 foot lanes, and a 12 foot right shoulder in each direction of travel. A concrete glare screen will be provided for physical separation between eastbound and westbound traffic. Acceleration and deceleration lanes at Keim Street Interchange and PA 724 Interchange will be improved to meet current design standards. Also see MPMS #s14698, 16738, 64222, 66986, and 84308.

Phase ROW ROW	<u>Fund</u> NHPP	EV2025					u	rs (\$ 000	")				
	NILIDD	FY2025	FY2026	FY2027	FY2028	FY2029	FY2030	FY2031	FY2032	FY2033	FY2034	FY2035	FY2036
ROW	INLIE		2,623										
11011	581		656										
UTL	NHPP					608							
UTL	581					152							
CON	NHPP					8,735							
CON	581					2,184							
CON	STU						3,735						
CON	581						934						
CON	STU							6,735					
CON	581							1,684					
CON	NHPP								3,693				
CON	STP								9,042				
CON	581								3,184				
CON	NHPP									12,735			
CON	581									3,184			
CON	NHPP										16,735		
CON	581										4,184		
CON	NHPP											16,735	
CON	STU											5,000	
CON	581											5,684	
CON	STU												5,000
CON	NHPP												12,735
CON	581												4,434
ı		0	3,279	0	0	11,679	4,669	8,419	15,919	15,919	20,919	27,419	22,169
ı		Total FY2	2025-2028	3,2	279	Total FY	2029-2032	40,6	886	Total FY	2033-2036	86,4	426

Pennsylvania - Highway Program (Status: TIP)

Chester

PLAN CENTER:

MPMS# 78530 Forrest Manor Road over Branch Elk Creek

LIMITS: No Let Date

IMPROVEMENT Bridge Repair/Replacement NHPP:

MUNICIPALITIES: Upper Oxford Township FC: AQ Code:S19

IPD:

PROJECT MANAGER: A. Harper CMP:

The purpose of this project is to address the poor condition of the bridge and provide continued safe and efficient multi-use circulation and vehicular access on Forest Manor Road over East Branch Big Elk Creek.

A final alternative for bridge rehabilitation or replacement is determined upon federal National Environmental Policy Act (NEPA) or stateCategorical Exclusion clearance.

					,	TIP Progr	am Yea	rs (\$ 000))				
<u>Phase</u>	<u>Fund</u>	FY2025	FY2026	FY2027	FY2028	FY2029	FY2030	FY2031	FY2032	FY2033	FY2034	FY2035	FY2036
PE	TOLL												
PE	BOF		227										
FD	TOLL												
FD	BOF							300					
ROW	BOF								25				
ROW	TOLL												
CON	BOF									940			
CON	TOLL												
		0	227	0	0	0	0	300	25	940	0	0	0
		Total FY2	2025-2028	2	227	Total FY2	2029-2032	3	325	Total FY	2033-2036		940

Pennsylvania - Highway Program (Status: TIP)

Chester

MPMS# 78617 PA 41 over White Clay Creek

LIMITS: Avondale Borough No Let Date

NHPP: IMPROVEMENT Bridge Repair/Replacement

FC: MUNICIPALITIES: Avondale Borough AQ Code:S19

PLAN CENTER:

IPD:

PROJECT MANAGER: TSS/M. Saintval CMP: Not SOV Capacity Adding

This project will rehabilitate and restore a bridge on PA 41 over White Clay Creek in Avondale Borough.

A final alternative for bridge rehabilitation or replacement is determined upon federal National Environmental Policy Act (NEPA) or state Categorical Exclusion clearance

						TIP Progr	am Yea	rs (\$ 000	0)				
<u>Phase</u>	<u>Fund</u>	FY2025	FY2026	FY2027	FY2028	FY2029	FY2030	FY2031	FY2032	FY2033	FY2034	FY2035	FY2036
PE	STP	478											
PE	185	119											
FD	STP	594											
FD	185	149											
ROW	STP	1,018											
ROW	185	255											
UTL	STP			360									
UTL	185			90									
CON	185			1,000									
CON	185				4,628								
		2,613	0	1,450	4,628	0	0	0	0	0	0	0	0
		Total FY2	2025-2028	8,0	691	Total FY2	2029-2032		0	Total FY	2033-2036		0

Pennsylvania - Highway Program (Status: TIP)

Chester

MPMS# 81744 Chester Valley Trail: P&T Phase 1

New

LIMITS: Whitford Bridge to Downingtown Trestle

No Let Date

IMPROVEMENT Bicycle/Pedestrian Improvement

NHPP:

FC:

MUNICIPALITIES: West Whiteland Township

AQ Code:A2

PLAN CENTER:

IPD:

PROJECT MANAGER:

CMP: Not SOV Capacity Adding

CMP Subcorridor(s): 7E

To develop a multi-use trail between the Whitford Bridge and Downingtown

Trestle along the alignment of the former Philadelphia and Thorndale Branch in West Whiteland, East Bradford, and East Caln townships. The Chester Valley Trail is part of the Circuit Trails network and this segment will serve as an important local and regional transportation resource. The Circuit is a planned 800-mile interconnected network of multi-use trails spanning Greater Philadelphia with Philadelphia and Camden as its hub, and is included in DVRPC's Long-Range Plan. Existing and future Circuit Trails are required to meet minimum design standards (10-feet wide, paved, and separated from traffic with limited exceptions) to reflect their intended use as the arteries of a dedicated, regional, non-motorized transportation system.

						TIP Progr	am Yea	rs (\$ 000	0)				
<u>Phase</u>	<u>Fund</u>	FY2025	FY2026	FY2027	FY2028	FY2029	FY2030	FY2031	FY2032	FY2033	FY2034	FY2035	FY2036
PE	LOC	380											
FD	LOC		380										
FD	LOC			380									
CON	TOLL												
CON	CRPU				2,000								
CON	TOLL												
CON	CRPU					3,096							
CON	TOLL												
CON	CRPU						904						
		380	380	380	2,000	3,096	904	0	0	0	0	0	0
		Total FY2	2025-2028	3,	140	Total FY	2029-2032	4,0	000	Total FY	2033-2036	;	0

Pennsylvania - Highway Program (Status: TIP)

Chester MPMS# 81794

Route 100 Trail: Graphite Mine Rd - Fellowship Rd

LIMITS:

No Let Date

NHPP: IMPROVEMENT Bicycle/Pedestrian Improvement

FC: MUNICIPALITIES: Upper Uwchlan Township

PLAN CENTER:

AQ Code:A2

IPD:

PROJECT MANAGER: D. Snyder CMP:

				1	TIP Progr	am Yea	rs (\$ 000	0)				
Phase Fund CON TAP	FY2025	FY2026 700	FY2027 I	FY2028	FY2029	FY2030	FY2031	FY2032	FY2033	FY2034	FY2035	FY2036
	0 Total FY2	700 2025-2028	0 70	0	0 Total FY2	0 2029-2032	0	0	0 Total FY	0 2033-2036	0	0

Pennsylvania - Highway Program (Status: TIP)

Chester
MPMS# 81882

Springfield Rd Clifton Heights R10

LIMITS:

No Let Date

IMPROVEMENT Streetscape NHPP:

MUNICIPALITIES: Clifton Heights Borough

PLAN CENTER:

AQ Code:A2

IPD:

PROJECT MANAGER: S. Finan CMP:

Infrastructure and safety upgrades to improve traffic and stormwater management along the Springfield Road corridor in Clifton Heights Borough.

FC:

				•	ΓIP Progr	am Yea	rs (\$ 000	0)				
Phase Fund CON 411	<u>FY2025</u> 1,300	FY2026	FY2027	FY2028	FY2029	FY2030	FY2031	FY2032	FY2033	FY2034	FY2035	FY2036
	1,300 Total FY2	0 2025-2028	0 1,:	0	0 Total FY2	0 2029-2032	0	0	0 Total FY	0 2033-2036	0	0

Pennsylvania - Highway Program (Status: TIP)

Chester

MPMS# 81887 Bridge and Starr Streets R10

LIMITS: No Let Date

IMPROVEMENT Streetscape NHPP:

MUNICIPALITIES: Phoenixville Borough FC: AQ Code:NRS

PLAN CENTER:

IPD:

PROJECT MANAGER: S. Finan CMP:

Improvements to Bridge and Starr streets, including the extension of Starr Street North to provide an additional exit for Ashland Street and improved SEPTA access in Phoenixville Borough.

						TIP Progr	am Yea	rs (\$ 000	0)				
<u>Phase</u>	<u>Fund</u>	FY2025	FY2026	FY2027	FY2028	FY2029	FY2030	FY2031	FY2032	FY2033	FY2034	FY2035	FY2036
CON	411	900											
CON	LOC	1,717											
		2,617	0	0	0	0	0	0	0	0	0	0	0
		Total FY2	2025-2028	2,6	617	Total FY2	2029-2032		0	Total FY	2033-2036	i	0

Pennsylvania - Highway Program (Status: TIP)

Chester

Niblock Alley R10

MPMS# 81888 LIMITS:

No Let Date

IMPROVEMENT Bicycle/Pedestrian Improvement

NHPP: FC:

MUNICIPALITIES: Oxford Borough

AQ Code:NRS

PLAN CENTER:

IPD:

CMP: PROJECT MANAGER: C. Bergeman

Improvements to Niblock Alley from Market to Hodgson Street, including the adjacent Broad Street Bridge, to transform it into a public street and gateway to downtown Oxford, with improved pedestrian safety and multimodal circulation. This will include an improved rail movement with a new switch.

					ΓIP Progr	am Yea	rs (\$ 000	0)				
Phase Fund CON 411	<u>FY2025</u> 854	FY2026	FY2027	FY2028	FY2029	FY2030	FY2031	FY2032	FY2033	FY2034	FY2035	FY2036
	854 Total FY2	0 2025-2028	0	0 354	0 Total FY	0 2029-2032	0	0	0 Total FY	0 2033-2036	0	0

Pennsylvania - Highway Program (Status: TIP)

Chester
MPMS# 81889 Propest Ave Pedestrian Improvements

LIMITS: No Let Date

IMPROVEMENT Other NHPP:

MUNICIPALITIES: West Grove Borough FC: AQ Code:A2

PLAN CENTER:

IPD:

PROJECT MANAGER: C. Bergeman CMP:

Multimodal improvements to Prospect Avenue in West Grove Borough.

						TIP Progr	am Yea	rs (\$ 000	0)					
<u>Phase</u> CON	<u>Fund</u> 411	<u>FY2025</u> 514	FY2026	FY2027	FY2028	FY2029	FY2030	FY2031	FY2032	FY2033	FY2034	FY2035	FY203	<u> 6</u>
		514 Total FY2	0 2025-2028	0	0 514	0 Total FY2	0 2029-2032	0	0	0 Total FY	0 2033-2036	0	0	0

Pennsylvania - Highway Program (Status: TIP)

Chester

MPMS# 82018 Harmny Hill Road over Valley creek

LIMITS: No Let Date

NHPP: IMPROVEMENT Bridge Repair/Replacement

FC: **MUNICIPALITIES**: East Bradford Township AQ Code:S19 PLAN CENTER:

IPD:

CMP: PROJECT MANAGER: A. Harper

The purpose of the project is to address the poor condition of the bridge and provide continued safe and efficient multi-use circulation and vehicular access on Harmony Hill Road over Valley Creek.

A final alternative for bridge rehabilitation or replacement is determined upon federal National Environmental Policy Act (NEPA) or stateCategorical Exclusion clearance.

						TIP Progr	am Yea	rs (\$ 000	0)				
<u>Phase</u>	<u>Fund</u>	FY2025	FY2026	FY2027	FY2028	FY2029	FY2030	FY2031	FY2032	FY2033	FY2034	FY2035	FY2036
PE	BOF		400										
PE	TOLL												
FD	TOLL												
FD	BOF							240					
ROW	TOLL												
ROW	BOF								25				
UTL	BOF								25				
UTL	TOLL												
CON	TOLL												
CON	BOF									1,300			
		0	400	0	0	0	0	240	50	1,300	0	0	0
		Total FY2	025-2028	4	400	Total FY2	2029-2032	2	290	Total FY	2033-2036	1,3	300

Pennsylvania - Highway Program (Status: TIP)

Chester

Pocopson Road at Street Road

New

LIMITS: Pocopson Road @ Street Road

No Let Date

IMPROVEMENT Intersection/Interchange Improvements

NHPP: FC:

MUNICIPALITIES: Pocopson Township

AQ Code:R1

PLAN CENTER:

MPMS# 82075

AQ Code.R1

PROJECT MANAGER:

CMP: Minor SOV Capacity

Funding will provide for the design, engineering, construction, utility, and right-of-way costs associated with the identified improvements necessary to address both safety and congestion concerns. This project will include the addition of a turn lane on the northbound segment of Pocopson Rd, a possible upgrade of signalization, and any turning movement enhancements deemed appropriate by project engineers.

					ı	TIP Progr	am Yea	rs (\$ 000	0)				
<u>Phase</u>	<u>Fund</u>	FY2025	FY2026	FY2027	FY2028	FY2029	FY2030	FY2031	FY2032	FY2033	FY2034	FY2035	FY2036
PE	581	150											
FD	STP		150										
FD	TOLL												
ROW	STP			100									
ROW	TOLL												
UTL	STP			100									
UTL	TOLL												
CON	581				1,750								
		150	150	200	1,750	0	0	0	0	0	0	0	0
		Total FY2	025-2028	2,2	250	Total FY	2029-2032		0	Total FY	2033-2036	;	0

Pennsylvania - Highway Program (Status: TIP)

Chester

MPMS# 84284 Doe Run Rd/Buck Run (Bridge)

LIMITS: Chester County Est Let Date: 3/26/2026

IMPROVEMENT Bridge Repair/Replacement NHPP:

MUNICIPALITIES: West Marlborough Township FC: 6 AQ Code:S19

PLAN CENTER:

PROJECT MANAGER: HNTB/N. Velaga CMP: Not SOV Capacity Adding

This project involves rehabilitating or replacing the Bridge at Doe Run Road over Black Run, bordering West Marlborough and East Fallowfiled Townships. The improvement is a breakout of MPMS #88706 for Bridge Rehabilitation in order to process federal authorization.

A final alternative for bridge rehabilitation or replacement is determined upon federal National Environmental Policy Act (NEPA) or state Categorical Exclusion clearance.

						TIP Progr	am Yea	rs (\$ 000	0)				
<u>Phase</u>	<u>Fund</u>	FY2025	FY2026	FY2027	FY2028	FY2029	FY2030	FY2031	FY2032	FY2033	FY2034	FY2035	FY2036
FD	STU	530											
ROW	185		164										
UTL	185			113									
CON	185			602									
CON	185				1,000								
CON	185					2,000							
		530	164	715	1,000	2,000	0	0	0	0	0	0	0
		Total FY2	2025-2028	2,4	409	Total FY2	2029-2032	2,0	000	Total FY	2033-2036	i	0

Pennsylvania - Highway Program (Status: TIP)

Chester

PLAN CENTER:

MPMS# 86272 Coventryville Road over French Creek

LIMITS: No Let Date

IMPROVEMENT Bridge Repair/Replacement NHPP:

MUNICIPALITIES: South Coventry Township FC: AQ Code:S19

IPD:

PROJECT MANAGER: A. Harper CMP:

The purpose of this project is to address the fair condition of the bridge and provide continued safe and efficient multi-use circulation and vehicular access on Conventryville Road Over French Creek.

A final alternative for bridge rehabilitation or replacement is determined upon federal National Environmental Policy Act (NEPA) or stateCategorical Exclusion clearance.

						TIP Progr	am Yea	rs (\$ 000	0)				
<u>Phase</u>	<u>Fund</u>	FY2025	FY2026	FY2027	FY2028	FY2029	FY2030	FY2031	FY2032	FY2033	FY2034	FY2035	FY2036
PE	TOLL												
PE	BOF		367										
FD	BOF							500					
FD	TOLL												
ROW	TOLL												
ROW	BOF								50				
UTL	BOF								25				
UTL	TOLL												
CON	BOF									1,610			
CON	TOLL												
		0	367	0	0	0	0	500	75	1,610	0	0	0
		Total FY20	25-2028	;	367	Total FY2	2029-2032		575	Total FY	2033-2036	1,0	610

Pennsylvania - Highway Program (Status: TIP)

Chester

PLAN CENTER:

MPMS# 86276 Township Road over West Branch of Big Elk Creek (CB #297)

LIMITS: Lower Oxford Township Est Let Date: 6/20/2024

IMPROVEMENT Bridge Repair/Replacement NHPP:

MUNICIPALITIES: Lower Oxford Township FC: AQ Code:S19

IPD: 17

PROJECT MANAGER: TSS/Gannett/A. Harper CMP: Not SOV Capacity Adding CMP Subcorridor(s): 5A

This project will include the removal and replacement of an existing poor condition, and Weight Restricted Bridge in New London Township.

A final alternative for bridge rehabilitation or replacement is determined upon federal National Environmental Policy Act (NEPA) or state Categorical Exclusion clearance.

						TIP Progr	am Yea	rs (\$ 000	0)				
<u>Phase</u>	<u>Fund</u>	FY2025	FY2026	FY2027	FY2028	FY2029	FY2030	FY2031	FY2032	FY2033	FY2034	FY2035	FY2036
CON	TOLL												
CON	sSTP	1,270											
CON	BOF	950											
		2,220	0	0	0	0	0	0	0	0	0	0	0
		Total FY2	2025-2028	2,	220	Total FY2	2029-2032		0	Total FY	2033-2036		0

Pennsylvania - Highway Program (Status: TIP)

Chester

MPMS# 86301 LancasterAve/BrandywineCk

LIMITS: Lancaster Ave at Brandywine Creek Est Let Date: 8/27/2026

IMPROVEMENT Bridge Repair/Replacement

S: Downingtown Borough FC:

MUNICIPALITIES: Downingtown Borough PLAN CENTER:

AQ Code:S19

IPD: 17

NHPP:

PROJECT MANAGER: TSS/M. Saintval CMP: Not SOV Capacity Adding CMP Subcorridor(s): 7E

This project will include the rehabilitation of the Lancaster Avenue/322 Bridge over the East Branch of Brandywine Creek in the Borough of Downingtown, Chester County.

10/26/2023: This project was combined with MPMS #104786 because it is a duplicate project.

						TIP Progr	am Yea	rs (\$ 000	0)				
<u>Phase</u>	<u>Fund</u>	FY2025	FY2026	FY2027	FY2028	FY2029	FY2030	FY2031	FY2032	FY2033	FY2034	FY2035	FY2036
CON	STP			1,242									
CON	581			311									
CON	STP				621								
CON	581				155								
CON	STP					863							
CON	581					216							
CON	STP						1,242						
CON	581						311						
CON	STP							2,242					
CON	581							561					
		0	0	1,553	776	1,079	1,553	2,803	0	0	0	0	0
		Total FY	2025-2028	2,	329	Total FY	2029-2032	5,4	435	Total FY	2033-2036	i	0

Pennsylvania - Highway Program (Status: TIP)

Chester

MPMS# 86302 Ewing Road over White Clay Creek Bridge

LIMITS: Penn Township Est Let Date: 3/13/2025

IMPROVEMENT Bridge Repair/Replacement NHPP:

MUNICIPALITIES: Penn Township FC: AQ Code:S19

PLAN CENTER: IPD:

PROJECT MANAGER: Plans/S. Hasan CMP: Not SOV Capacity Adding

This project will include the replacement of two separate bridges along SR 3044/Ewing Road over the Middle Branch of White Clay Creek in Penn Township, Chester County.

A final alternative for bridge rehabilitation or replacement is determined upon federal National Environmental Policy Act (NEPA) or state Categorical Exclusion clearance.

					•	TIP Progr	am Yea	rs (\$ 000	0)				
<u>Phase</u>	<u>Fund</u>	FY2025	FY2026	FY2027	FY2028	FY2029	FY2030	FY2031	FY2032	FY2033	FY2034	FY2035	FY2036
FD	185	149											
ROW	185	119											
UTL	185		18										
CON	185			1,131									
CON	185				500								
		268	18	1,131	500	0	0	0	0	0	0	0	0
		Total FY2	2025-2028	1,9	917	Total FY2	2029-2032		0	Total FY	2033-2036	;	0

Pennsylvania - Highway Program (Status: TIP)

Chester

PLAN CENTER: Town Center

MPMS# 87781 US 30, Coatesville Downingtown Bypass (CER-Eastern Section)

LIMITS: US 30, from East of Reeceville Rd Interchange to Quarry Rd.

Est Let Date: 3/16/2028

IMPROVEMENT Roadway RehabilitationNHPP: YMRPID:137MUNICIPALITIES: East Caln TownshipFC: 12; 14; 16; 17;AQ Code:2045M

19

IPD: 17

PROJECT MANAGER: TSS/S. Fellin CMP: Major SOV Capacity CMP Subcorridor(s): 7E

This project provides for the final design, right-of-way, utility and construction phases of the Coatesville-Downingtown Bypass Reconstruction - eastern section - by reconstructing and widening the mainline shoulders; replacing and widening the mainline bridge superstructures; constructing new ramps (to complete partial interchanges); reconstructing, realigning, and lengthening all on and off ramps (to provide storage length for traffic signals and/or ramp metering); and reconstructing arterial overpasses.

The overall corridor construction cost estimate is \$784 million. MPMS# 14532 provides for the preliminary design portion of this project and the western section, as well as additional study work to determine the approach for this eastern section. MPMS #s 107551, 107553, and 107554 contains the construction of the western section, originally housed under MPMS# 84884.

Project CMP (Congestion Management Process) commitments include expansion of Intelligent Transportation Systems (ITS) equipment throughout the corridor, signal improvements on parallel arterials, numerous improvements to rail transit stations and services in consultation with SEPTA and Amtrak, improved access to rail stations, sidewalks and other improvements for pedestrians and bicyclists on parallel arterials, investigation of park-and-ride locations, and outreach to employers to promote transportation demand management strategies. See DVRPC's 2016-2017 memorandum on supplemental strategies for details related to this project.

\$125.353M out of an estimated \$632.848M (2023 CON estimate of \$530M YOE'd to FY29) is programmed for construction beginning in FY29. The construction balance that is not shown in FY29-FY36 is in the Long-Range Plan.

						TIP Progr	am Yea	rs (\$ 000	0)					\neg
<u>Phase</u>	<u>Fund</u>	FY2025	FY2026	FY2027	FY2028	FY2029	FY2030	FY2031	FY2032	FY2033	FY2034	FY2035	FY2036	
PE	STU	2,957												
PE	STU		2,957											
PE	STP			3,938										
PE	STU			3,024										П
PE	STU				5,000									
PE	STP				3,995									
FD	STU				1,643									
FD	581				411									
FD	STU					4,889								
FD	581					1,222								
FD	STU						12,500							
FD	581						3,125							
FD	STU							12,500						
FD	581					4 00 4		3,125						
ROW	STU					4,864								
ROW	581 STU					1,216	004							
UTL UTL	STU 581						984 246							
CON	581					3,582	240							
CON	185					4,326								
CON	185					2,000								
CON	581					2,000	2,082							
CON	185						8,326							
CON	185						0,020	4,082						
CON	185							16,326						
CON	185							.0,020	4,082					
CON	185								16,326					
CON	185								-,-	16,326				

Pennsylvania - Highway Program (Status: TIP)

		Total FY2	2025-2028	23,9	25	Total FY	2029-2032	2 105,8	03	Total FY	2033-2036	64,2	21
		2,957	2,957	6,962	11,049	22,099	27,263	36,033	20,408	20,408	9,080	18,920	15,813
CON	581												
CON	STU												
CON	185												15,813
CON	185											18,920	
CON	185										4,010		
CON	185										5,070		
CON	185									4,082			

MPMS# 98035 Water Works Road over Rock Run

LIMITS: West Caln Township

IMPROVEMENT Bridge Repair/Replacement

MUNICIPALITIES: West Caln Township

PLAN CENTER:

NHPP:

FC:

AQ Code:S19

Est Let Date: 8/13/2026

IPD:

PROJECT MANAGER: Plans/S. Hasan CMP: Not SOV Capacity Adding

This project involves rehabilitating or replacing the Bridge at Water Works Road over Rock Run in West Caln Township. The improvement is a breakout of MPMS #88706 for Bridge Rehabilitation in order to process federal authorization.

A final alternative for bridge rehabilitation or replacement is determined upon federal National Environmental Policy Act (NEPA) or state Categorical Exclusion clearance.

					•	ΓIP Progr	am Yea	rs (\$ 000	0)				
<u>Phase</u>	<u>Fund</u>	FY2025	FY2026	FY2027	FY2028	FY2029	FY2030	FY2031	FY2032	FY2033	FY2034	FY2035	FY2036
ROW	BOF	101											
ROW	185	25											
UTL	BOF			74									
UTL	185			19									
CON	BOF			1,545									
CON	185			386									
		126	0	2,024	0	0	0	0	0	0	0	0	0
		Total FY2	2025-2028	2,	150	Total FY	2029-2032		0	Total FY	2033-2036	;	0

Pennsylvania - Highway Program (Status: TIP)

Chester

MPMS# 98039 Ship Road over Valley Creek (Bridge)

LIMITS: West Whiteland Township Est Let Date: 8/22/2024

IMPROVEMENT Bridge Repair/Replacement NHPP:

MUNICIPALITIES: West Whiteland Township FC: AQ Code:S19

PLAN CENTER: IPD: 17

PROJECT MANAGER: Plans/S. Hasan CMP: Not SOV Capacity Adding

This project will include the removal and replacement of an existing poor condition bridge along Ship Road in West Whiteland Township, Chester County.

				٦	TIP Progra	am Yea	rs (\$ 000	0)					
Phase Fund CON 185	<u>FY2025</u> <u>I</u> 1,433	FY2026	FY2027 <u>F</u>	FY2028	FY2029	FY2030	FY2031	FY2032	FY2033	FY2034	FY2035	FY203	6
	1,433 Total FY20	0 25-2028	0 1,43	0	0 Total FY2	0 029-2032	0	0	0 Total FY	0 '2033-2036	0	0	0

Pennsylvania - Highway Program (Status: TIP)

Chester

MPMS# 98041 Birchrun Road over Birch Run (Bridge)

LIMITS: West Vincent Township Est Let Date: 11/7/2024

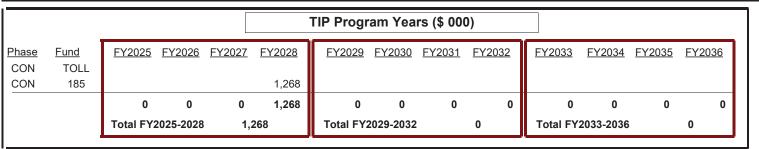
IMPROVEMENT Bridge Repair/Replacement NHPP:

MUNICIPALITIES: West Vincent Township FC: AQ Code:S19

PLAN CENTER: IPD: 16

PROJECT MANAGER: Plans/S. Hasan CMP: Not SOV Capacity Adding

This project will include the removal and replacement of an existing poor condition Bridge in West Vincent Township.



Pennsylvania - Highway Program (Status: TIP)

Chester

MPMS# 98042 Conestoga Rd o/ Pickering

LIMITS: West Pikeland Township Est Let Date: 4/22/2025

IMPROVEMENT Bridge Repair/Replacement NHPP:

MUNICIPALITIES: West Pikeland Township FC: AQ Code:S19

PLAN CENTER:

PROJECT MANAGER: Plans/S. Hasan CMP: Not SOV Capacity Adding

This project will include the replacement of the bridge spanning Conestoga Road over branch of Pickering Creek in West Pikeland Township.

A final alternative for bridge rehabilitation or replacement is determined upon federal National Environmental Policy Act (NEPA) or state Categorical Exclusion clearance.

						TIP Progi	am Yea	rs (\$ 000	0)				
<u>Phase</u>	<u>Fund</u>	FY2025	FY2026	FY2027	FY2028	FY2029	FY2030	FY2031	FY2032	FY2033	FY2034	FY2035	FY2036
CON	STU	760											
CON	185	190											
CON	STU		760										
CON	185		190										
İ		950	950	0	0	0	0	0	0	0	0	0	0
		Total FY2	2025-2028	1,9	900	Total FY	2029-2032		0	Total FY	2033-2036	;	0

Pennsylvania - Highway Program (Status: TIP)

Chester

MPMS# 98223 Creek Road over Pickering Creek (Bridge)

LIMITS: Thompson Davis Bridge No Let Date

IMPROVEMENT Bridge Repair/Replacement

MUNICIPALITIES: Schuylkill Township FC: AQ Code:S19

PLAN CENTER:

IPD: 12

NHPP:

PROJECT MANAGER: TSS/Gannett/A. Harper CMP: Not SOV Capacity Adding CMP Subcorridor(s): 9B

This project is a replacement of the county owned Thompson Davis Bridge (#175), carrying Creek Road (T542) over Pickering Creek in Schuylkill Township, Chester County. This bridge is listed in the 1986 Bridge Bill (Act 100, pg 360, ID MM). BMS# 15701505420175.

Funding for this project will be drawn down from the County Bridge Line Item (MPMS# 95447) at the appropriate time.

				7	ΓIP Progr	am Yea	rs (\$ 000	0)				
Phase Fund CON BRIP	<u>FY2025</u> 3,800	FY2026	FY2027	FY2028	FY2029	FY2030	FY2031	FY2032	FY2033	FY2034	FY2035	FY2036
	3,800 Total FY	0 2025-2028	0 3,8	0	0 Total FY2	0 2029-2032	0	0	0 Total FY	0 2033-2036	0	0

Pennsylvania - Highway Program (Status: TIP)

Chester

MPMS# 98224 Spring City Road over Stony Run (Bridge)

LIMITS: East Pikeland Township No Let Date

NHPP:

IMPROVEMENT Bridge Repair/Replacement

MUNICIPALITIES: East Pikeland Township FC: AQ Code:S19

PLAN CENTER:

IPD: 16

PROJECT MANAGER: TSS/Gannett/A. Harper CMP: Not SOV Capacity Adding CMP Subcorridor(s): 9A

This project is a replacement of the county owned Cromby's Bridge (#205) carrying Spring City Road over Stony Run in East Pikeland Township, Chester County. This project was included in the 2008 Bridge Bill (Act 96, pg 96). BMS# 15701505540205

Funding for this project will be drawn down from the County Bridge Line Item (MPMS# 95447) at the appropriate time.

				1	TIP Progr	am Yea	rs (\$ 000	0)				
Phase Fund CON BRIP	FY2025 3,000	FY2026	FY2027	FY2028	FY2029	FY2030	FY2031	FY2032	FY2033	FY2034	FY2035	FY2036
	3,000 Total FY2	0 2025-2028	0 3,0	0	0 Total FY2	0 2029-2032	0	0	0 Total FY	0 2033-2036	0	0

Pennsylvania - Highway Program (Status: TIP)

Chester

MPMS# 102708 PA 41 at PA 841 Improvements

LIMITS: London Grove Township Est Let Date: 4/10/2025

IMPROVEMENT Intersection/Interchange Improvements

NHPP: Y

MUNICIPALITIES: London Grove Township FC: AQ Code:2035M

PLAN CENTER:

PROJECT MANAGER: TSS/S. Fellin CMP: Minor SOV Capacity

Construction of a roundabout is anticipated at this location. The project will provide a safe and efficient means of accommodating the regional movement of people, goods and services and to provide for local access connections to support the existing community and businesses in the village of Chatham. Currently, the intersection of PA 41 & PA 841 has a confusing layout, traffic is forecasted to operate in LOS E on the PA 841 approaches to the intersection in the design year (2035), and there are limited pedestrian accommodations.

Pursuant to the completion of a needs assessment in 2014, an alternatives analysis, identified ten alternative concepts. Five of these alternatives were selected for additional evaluation. A preferred alternative for this intersection will be determined, which may take several years due to the complexity of the engineering solutions and environmental features and impacts. An improvement study of Chatham village recommended a gateway treatment on PA 41 that would support many of the short-listed alternatives. This gateway project is a companion project, MPMS #105755.

						TIP Progr	am Yea	rs (\$ 000	0)				
<u>Phase</u>	<u>Fund</u>	FY2025	FY2026	FY2027	FY2028	FY2029	FY2030	FY2031	FY2032	FY2033	FY2034	FY2035	FY2036
FD	STP	454											
FD	581	113											
ROW	STP	1,108											
ROW	581	277											
UTL	STU		93										
UTL	581		23										
CON	STP		1,163										
CON	581		291										
CON	STP			1,163									
CON	581			291									
CON	STP				1,163								
CON	581				291								
CON	STP					1,163							
CON	581					291							
CON	STP						1,163						
CON	581						291						
		1,952	1,570	1,454	1,454	1,454	1,454	0	0	0	0	0	0
		Total FY	2025-2028	6,4	430	Total FY	2029-2032	2,9	908	Total FY	2033-2036		0

Pennsylvania - Highway Program (Status: TIP)

Chester

MPMS# 102709 PA 41 & SR 926 Improvements

LIMITS: Intersection of PA 41 and SR 926 Est Let Date: 8/24/2023

IMPROVEMENT Intersection/Interchange Improvements

NHPP: Y

MUNICIPALITIES: Londonderry Township FC: AQ Code:2025M

PLAN CENTER: IPD: 13

PROJECT MANAGER: TSS/S. Fellin CMP: Minor SOV Capacity

Construction of a roundabout is anticipated at this location. Improvements will provide an opportunity for all users to make safe movements at the four-way PA 41/PA 926 intersection that is currently skewed at approximately 23 degrees, as well as accommodate future traffic demands. Presently, traffic control consists of stop signs on the minor street (PA 926) approaches, with no posted turn restrictions. The approaches of PA 41 consists of one left turn lane and one shared through/right turn lane, while the approaches of PA 926 consists of a single shared left turn/through/right turn lane. After the completion of a needs assessment in 2014, an alternatives analysis identified four alternatives; three of these alternatives (including two alternatives that contain a roundabout) were selected for further evaluation.

PE activities are being completed under MPMS# 14484.

Other PA 41 intersection projects: PA 41 & Newark Rd - MPMS# 98096 PA 41 & SR 841 - MPMS# 102708

						TIP Progr	am Yea	rs (\$ 000	0)					
Phase CON	<u>Fund</u> STU	<u>FY2025</u> 875	FY2026	FY2027	FY2028	FY2029	FY2030	FY2031	FY2032	FY2033	FY2034	FY2035	FY2036	<u>}</u>
		875	0	0	0	0	0	0	0	0	0	0	C	0
		Total FY2	2025-2028		375	Total FY	2029-2032		0	Total FY	2033-2036		0	

Pennsylvania - Highway Program (Status: TIP)

Chester

MPMS# 103589 County Bridge #38 Pusey Mill Rd over Big Elk Creek

New

LIMITS: Upper Oxford Township

No Let Date

IMPROVEMENT Bridge Repair/Replacement

NHPP:

MUNICIPALITIES: Penn Township; Upper Oxford Township

FC:

AQ Code:S19

PLAN CENTER:

IPD:

PROJECT MANAGER:

CMP: Not SOV Capacity Adding

Funding will provide for the design, engineering, construction, utility, and right-of-way costs associated with returning this bridge to a state of good repair. This bridge borders Upper Oxford and Penn Townships.

A final alternative for bridge rehabilitation or replacement is determined upon federal National Environmental Policy Act (NEPA) or state Categorical Exclusion clearance.

						TIP Progr	am Yea	rs (\$ 000	0)				
<u>Phase</u>	<u>Fund</u>	FY2025	FY2026	FY2027	FY2028	FY2029	FY2030	FY2031	FY2032	FY2033	FY2034	FY2035	FY2036
PE	185	500											
FD	STP		400										
FD	TOLL												
ROW	STP		75										
ROW	TOLL												
UTL	STP			75									
UTL	TOLL												
CON	185										2,000		
		500	475	75	0	0	0	0	0	0	2,000	0	0
		Total FY2	2025-2028	1,0)50	Total FY	2029-2032		0	Total FY	2033-2036	2,0	000

Pennsylvania - Highway Program (Status: TIP)

Chester

PLAN CENTER:

MPMS# 104807 US 30 Sinkhole Remediation 2024

LIMITS: No Let Date

IMPROVEMENT Signal/ITS Improvements NHPP:

MUNICIPALITIES: West Whiteland Township FC: AQ Code:X13

IPD:

PROJECT MANAGER: S. Fellin CMP:

Construction of permanent sinkhole repairs at two locations along US 30 between Business 30 interchange and Clover Mill Road in Chester County, West Whiteland Township. This project will provide a permanent solution to address these repeat sinkhole areas, to maintain traffic on US 30 and reduce future unplanned traffic restrictions, delays, and shutdowns.

Proposed improvements include subsurface grouting to reinforce and strengthen the roadway sub-grade to improve resilience and prevent sinkholes, pavement reconstruction, and drainage improvements as needed.

Sinkhole location on eastbound 30 is at milepost 281.5 and westbound sinkhole is at milepost 281.7.

					ΓIP Progr	ram Yea	rs (\$ 000	0)				
Phase Fund CON PRTCT	FY2025 5,980	FY2026	FY2027	FY2028	FY2029	FY2030	FY2031	FY2032	FY2033	FY2034	FY2035	FY2036
	5,980 Total FY2	0 2025-2028	0 5,9	0 980	0 Total FY:	0 2029-2032	0	0	0 Total FY	0 2033-2036	0	0

Pennsylvania - Highway Program (Status: TIP)

Chester

PLAN CENTER:

MPMS# 107551 SR30/SR10 to Business 30 Interchange Improvement

LIMITS: 1,250' west of SR 10 in WestSadsbury to approx. 1,500' east of the bridge o/ Old

Est Let Date: 9/17/2029

IMPROVEMENT Intersection/Interchange Improvements NHPP: MRPID:48

MUNICIPALITIES: Sadsbury Township; West Sadsbury Township FC: AQ Code:R1

IPD: 15

PROJECT MANAGER: TSS/S, Fellin CMP: Minor SOV Capacity CMP Subcorridor(s): 7F

The proposed Octorara Trail (SR 0010)/Lincoln Highway (Business US 30) Interchange project (US 30, Section 010) is being undertaken in conjunction with corridor wide improvements planned for the 14.5-mile US 30 Coatesville – Downingtown Bypass. The project extends along US 30 from approximately 1,250 feet west of SR 10 in West Sadsbury Township to approximately 1,500 feet east of the highway's bridge over Old Mill Road in Sadsbury Township. Planned work will consist of the full reconstruction of US 30 to upgrade the existing roadway which is approaching the end of its serviceable life. Reconfiguration of the interchange with Business US 30 will be considered to address the existing nonconventional split of the two roadways. The project will also address deficient median conditions, shoulder widths and the functionally obsolete bridges (Business US 30 over EB US 30 and US 30 over Old Mill Road) within the project limits. The addition of turning lanes at the SR 10 intersection will be made to improve movement through the intersection.

This is a breakout of MPMS #84884

						TIP Progr	am Yea	rs (\$ 000	D)				
<u>Phase</u>	<u>Fund</u>	FY2025	FY2026	FY2027	FY2028	FY2029	FY2030	FY2031	FY2032	FY2033	FY2034	FY2035	FY2036
FD	NHPP	5,222											
FD	581	1,306											
ROW	NHPP		6,306										
ROW	581		1,577										
UTL	NHPP					2,128							
UTL	581					532							
CON	SPK-NHPF					20,000							
CON	581					5,000							
CON	SPK-NHPF						20,000						
CON	NHPP						9,501						
CON	581						5,000						
CON	581						2,375						
CON	NHPP							9,001					
CON	581							2,250					
CON	NHPP								9,001				
CON	581								2,250				
CON	NHPP									9,001			
CON	581									2,250			
CON	NHPP										9,001		
CON	581										2,250		
		6,528	7,883	0	0	27,660	36,876	11,251	11,251	11,251	11,251	0	0
		Total FY2	2025-2028	14,4	111	Total FY	2029-2032	87,0)38	Total FY	2033-2036	22,	502

Pennsylvania - Highway Program (Status: TIP)

Chester

PLAN CENTER:

MPMS# 107553 SR30 & Airport Rd Interchange Improvement

LIMITS: 1,500' east of bridge o/ Old MillRd in Sadsbury to approx. 0.2 miles east of Wag Est Let Date: 1/29/2026

IMPROVEMENT Intersection/Interchange Improvements

NHPP:

MRPID:48

MUNICIPALITIES: Valley Township; West Caln Township FC: AQ Code:2045M

IPD: 18

PROJECT MANAGER: TSS/S. Fellin CMP: Major SOV Capacity CMP Subcorridor(s): 7F

The planned Airport Road Interchange project (US 30, Section AIR) is being undertaken in conjunction with corridor wide improvements planned for the 14.5-mile US 30 Coatesville – Downingtown Bypass. The project extends along US 30 from approximately 1,500 feet east of the highway's bridge over Old Mill Road in Sadsbury Township to approximately 0.2 miles east of Wagontown Road in Valley Township. Planned work will consist of the full reconstruction of US 30 to upgrade the existing roadway which is approaching the end of its serviceable life. The Airport Road interchange will be reconfigured to address the short acceleration/deceleration ramp lengths and add the missing westbound entrance and eastbound exit ramps. As part of the interchange reconfiguration turning lanes will be added to Airport Road and West Highland Boulevard will be relocated to align with Highland Boulevard/Airport Road intersection. The project will also address deficient median conditions, shoulder widths and the functionally obsolete bridges (Airport Road over US 30 and US 30 over Wagontown Road) within the project limits. No additional travel lanes are proposed for any of the project roadways

This is a breakout of MPMS #84884

						TIP Progr	am Yea	rs (\$ 000	0)					
Phase FD FD ROW ROW UTL UTL CON CON CON	Fund TOLL NHPP NHPP 581 NHPP 581 581 581 SPK-NHPF STP NHPP	FY2025 9,000 5,979 1,494	5,979 1,494	6,496 1,624 10,000 2,477 5,979	FY2028	,		rs (\$ 000 FY2031	FY2032	FY2033	FY2034	FY2035	FY2036	
CON	581 SPK-NHPF NHPP STP 581 581 STP SPK-NHPF 581 NHPP STP 581 STU STP 581 STU STP 581 STU			4,614	15,000 5,979 3,019 3,750 1,494	4,367 5,000 1,250	9,873 5,760 3,908	7,873 3,129 1,968	21,851 5,463					
CON CON CON CON CON	STU 581 STU STP 581 581									3,199 4,706	27,000 11,611 7,500 2,902			

Pennsylvania - Highway Program (Status: TIP)

Chester			
CON STU			2,000
CON STP			19,462
CON 581			4,865
	16,473 7,473 31,190 29,242 Total FY2025-2028 84,378	10,617 19,541 12,970 27,314 Total FY2029-2032 70,442	7,905 49,013 26,327 0 Total FY2033-2036 83,245

Pennsylvania - Highway Program (Status: TIP)

Chester

PLAN CENTER:

MPMS# 107554 US30 & PA82 Interchange Improvement

LIMITS: 0.2 miles east of Wagontown Rd in Valley to 0.1 miles west of SR 340 bridge o/ Est Let Date: 12/9/2027

IMPROVEMENT Intersection/Interchange Improvements NHPP: MRPID:48

MUNICIPALITIES: Valley Township; West Caln Township FC: AQ Code:R3

IPD: 18

PROJECT MANAGER: TSS/S, Fellin CMP: Minor SOV Capacity CMP Subcorridor(s): 7F

The planned SR 82 Interchange project (US 30, Section 082) is being undertaken in conjunction with corridor wide improvements planned for the 14.5-mile US 30 Coatesville – Downingtown Bypass. The project extends along US 30 from approximately 0.2 miles east of Wagontown Road in Valley Township to 0.1 miles west of the SR 340 bridge over US 30 in Caln Township. Planned work will consist of the full reconstruction of US 30 to upgrade the existing roadway which is approaching the end of its serviceable life. Reconfiguration of the interchange with SR 82 will be undertaken to address substandard acceleration/deceleration ramp lengths and poor geometry of the westbound exit ramp. The project will also address deficient median conditions, shoulder widths and the functionally obsolete bridges (US 30 over W. Brandywine Creek, US 30 over SR 82, & US 30 over Moore Road) within the project limits. Reconfiguration of the SR 82/SR 340 intersection will also be undertaken as part of the project to improve movement through the intersection. No additional travel lanes are proposed on any of the roadways involved in the project.

This is a breakout of MPMS #84884.

						TIF	Progr	am Yea	rs (\$ 000	0)					٦
<u>Phase</u>	<u>Fund</u>	FY2025	FY2026	FY2027	FY2028	Ï	FY2029	FY2030	FY2031	FY2032	FY2033	FY2034	FY2035	FY2036	
FD	NHPP	10,085													
FD	581	2,521													
ROW	NHPP						6,081								
ROW	581						1,520								
ROW	NHPP							6,081							
ROW	581							1,520							
UTL	581							4,697							
CON	SPK-NHPF							10,000							
CON	581							2,500							
CON	NHPP								28,416						
CON	SPK-NHPF								10,000						
CON	581								2,500						
CON	581								7,104						
CON	SPK-NHPF									10,000					
CON	581									2,500					
CON	STU										29,117				
CON	581										7,104				
CON	STU											23,715			
CON	STP											2,000			
CON	581											7,104			
CON	STP												3,591		
CON	STU												14,212		
CON	NHPP												10,613		
CON	581												7,104	F 740	
CON	NHPP													5,713	
CON	STP													6,051	
CON	STU STU													6,704	
CON	510 581													21,703	
CON	581 581													15,211 7,104	
CON	581													7,104	1 1

Est Let Date: 10/10/2024

NHPP:

DVRPC FY2025-2028 TIP for PA

Pennsylvania - Highway Program (Status: TIP)

Chester													
	12,606	0	0	0	7,601	24,798	48,020	12,500	36,221	32,819	35,520	69,590	
	Total FY2025	-2028	12,606		Total FY	2029-2032	92,9	19	Total FY	2033-2030	6 174,1	50	
								-					'

MPMS# 107945 Art School Rd O/ Br Pickering Creek (Bridge)

LIMITS: West Pikeland Township

IMPROVEMENT Bridge Repair/Replacement

FC: **MUNICIPALITIES:** West Pikeland Township

AQ Code:S19

PLAN CENTER: IPD: 12

PROJECT MANAGER: Plans/S. Hasan CMP: Not SOV Capacity Adding

The project involves replacing two bridges along Art School Road (SR 1024) over a branch of Pickering Creek, in West Pikeland Township, Chester County. The proposed work also includes resurfacing the pavement between the two bridges, guide rail, and drainage improvements. The existing structures, both of which were built in 1920, will be replaced on similar horizontal and vertical alignments.

						TIP Progr	am Yea	rs (\$ 000	0)				
<u>Phase</u>	<u>Fund</u>	FY2025	FY2026	FY2027	FY2028	FY2029	FY2030	FY2031	FY2032	FY2033	FY2034	FY2035	FY2036
CON	TOLL												
CON	BOF	995											
CON	TOLL												
CON	BOF		995										
CON	TOLL												
CON	BOF			995									
		995	995	995	0	0	0	0	0	0	0	0	0
		Total FY2	2025-2028	2,	985	Total FY	2029-2032		0	Total FY	2033-2036		0

Pennsylvania - Highway Program (Status: TIP)

Chester

MPMS# 110311 PA 41 at State Road Intersection

LIMITS: PA 41 at State Road Est Let Date: 3/12/2026

IMPROVEMENT Intersection/Interchange Improvements NHPP:

MUNICIPALITIES: Avondale Borough FC: AQ Code:R1

PLAN CENTER: IPD: 20

PROJECT MANAGER: TSS/M. Saintval CMP: Not SOV Capacity Adding CMP Subcorridor(s): 5A

This project will address the geometry of the intersection, realign the intersection, improve sight distance, improve turning lanes, incorporate ITS, improve sidewalk and pedestrian access, and accommodate heavy vehicle traffic at the intersection.

					•	ΓIP Progr	am Yea	rs (\$ 000	0)				
<u>Phase</u>	<u>Fund</u>	FY2025	FY2026	FY2027	FY2028	FY2029	FY2030	FY2031	FY2032	FY2033	FY2034	FY2035	FY2036
FD	581	563											
ROW	STU	120											
ROW	STU		120										
UTL	581		232										
CON	581		3,650										
CON	581			3,306									
		683	4,002	3,306	0	0	0	0	0	0	0	0	0
		Total FY2	2025-2028	7,9	991	Total FY	2029-2032		0	Total FY	2033-2036		0

Pennsylvania - Highway Program (Status: TIP)

Chester

MPMS# 110312 Baltimore Pike/Newark Road Intersection Improvements

LIMITS: Baltimore Pike at Newark Road

NHPP:

IMPROVEMENT Intersection/Interchange Improvements

MUNICIPALITIES: New Garden Township

FC:

AQ Code:R1

No Let Date

PLAN CENTER:

IPD: 22

PROJECT MANAGER: EE/J. Brown

CMP: Minor SOV Capacity

CMP Subcorridor(s): 5A

This project is located in the village of Toughkenamon in New Garden Township, Chester County. This project will improve safety by realigning the northern leg of Newark Road at Baltimore Pike and upgrading and modernizing the traffic signal, including pedestrian signals and emergency preemption. Dedicated left-turn lanes on all four approaches, as well as a right-turn lane from northbound Newark Road to eastbound Baltimore Pike will be installed. Turning radii will be widened to accommodate trucks and larger vehicles. Access management enhancements and driveway adjustments for homes and businesses will improve access management. New sidewalk connections and ADA compliant curb ramps will be installed.

						TIP Progr	am Yea	rs (\$ 000))				
<u>Phase</u>	<u>Fund</u>	FY2025	FY2026	FY2027	FY2028	FY2029	FY2030	FY2031	FY2032	FY2033	FY2034	FY2035	FY2036
FD	STU	1,000											
FD	STU		1,000										
ROW	STU		1,353										
UTL	581					849							
UTL	581						764						
CON	581						5,469						
CON	581							4,397					
		1,000	2,353	0	0	849	6,233	4,397	0	0	0	0	0
		Total FY2	2025-2028	3,	353	Total FY2	2029-2032	11,4	179	Total FY	2033-2036	i	0

Pennsylvania - Highway Program (Status: TIP)

Chester

MPMS# 110765 Pickering Dam Road over Branch of Pickering Creek

LIMITS: Charlestown Township Est Let Date: 10/9/2025

IMPROVEMENT Bridge Repair/Replacement NHPP:

MUNICIPALITIES: Charlestown Township FC: AQ Code:S19

PLAN CENTER: IPD:

PROJECT MANAGER: Plans/S. Hasan CMP: Not SOV Capacity Adding

This project involves rehabilitating or replacing the Bridge at Pickering Dam Road over Branch Pickering Creek in Charlestown Township.

A final alternative for bridge rehabilitation or replacement is determined upon federal National Environmental Policy Act (NEPA) or state Categorical Exclusion clearance.

					-	ΓIP Progr	am Yea	rs (\$ 000	0)				
<u>Phase</u>	<u>Fund</u>	FY2025	FY2026	FY2027	FY2028	FY2029	FY2030	FY2031	FY2032	FY2033	FY2034	FY2035	FY2036
ROW	185	82											
UTL	185		34										
CON	185		1,107										
CON	185			1,107									
		82	1,141	1,107	0	0	0	0	0	0	0	0	0
		Total FY2	2025-2028	2,	330	Total FY	2029-2032		0	Total FY	2033-2036	;	0

Pennsylvania - Highway Program (Status: TIP)

Chester

MPMS# 111572 St. Peter's Road Retaining Wall Project

No Let Date LIMITS: Chester County

NHPP: **IMPROVEMENT** Roadway Rehabilitation

FC: **MUNICIPALITIES:** Warwick Township AQ Code:S10 PLAN CENTER:

IPD:

PROJECT MANAGER: Gannett/M. Urban CMP: Not SOV Capacity Adding

This project will address roadway structural deficiencies at 4041 St. Peters Road, 190 feet north of Rock Run Road, where half of the southbound lane is subsiding away from the roadbed for approximately 300 feet. The roadway is cut and benched into a hillside with steep slopes. The pavement currently exhibits longitudinal tension cracking along the inside curve of the southbound lane between the guiderail to more than halfway into the southbound lane. The southbound lane is closed and protected by a concrete barrier. Both directions of traffic use the northbound lane under stop/yield conditions.

						TIP Progr	am Yea	rs (\$ 000	0)				
<u>Phase</u>	<u>Fund</u>	FY2025	FY2026	FY2027	FY2028	FY2029	FY2030	FY2031	FY2032	FY2033	FY2034	FY2035	FY2036
FD	581	350											
ROW	581	76											
UTL	581		79										
CON	581		1,712										
CON	581			1,785									
CON	581				1,639								
		426	1,791	1,785	1,639	0	0	0	0	0	0	0	0
		Total FY2	2025-2028	5,0	641	Total FY2	2029-2032		0	Total FY	2033-2036	;	0

Pennsylvania - Highway Program (Status: TIP)

Chester
MPMS# 111761 Lincoln Highway Streetscape Improvements

Return

LIMITS: First Avenue to 4th Street

No Let Date

IMPROVEMENT Streetscape

NHPP:

FC:

MUNICIPALITIES: Coatesville City

AQ Code:A2

PLAN CENTER:

IPD:

PROJECT MANAGER: E. Reagle

CMP: Not SOV Capacity Adding

This project is located on Lincoln Highway (Business Route US 30) between First Avenue (PA 82) and 4th Street in the City of Coatesville, Chester County. Lincoln Highway serves as the major east-west roadway in the City and First Avenue provides north-south connectivity. This project will improve pedestrian facilities between the recently completed intersection improvement at PA 82 and Lincoln Highway and the Third Street Streetscape, and will improve connectivity to AMTRAK's Coatesville Train Station. The City of Coatesville is continuing to advance projects to create opportunities for revitalization and redevelopment of the City core. This project is a continuation of the planned improvements and is intended to improve pedestrian facilities and refresh the appearance of the main street. This project was awarded TIIF(e581) funding previously.

				•	ΓIP Progr	am Yea	rs (\$ 000	0)				
Phase Fund CON 411	<u>FY2025</u> 122	FY2026	FY2027	FY2028	FY2029	FY2030	FY2031	FY2032	FY2033	FY2034	FY2035	FY2036
	122	0	0	0	0	0	0	0	0	0	0	0
	Total FY	2025-2028	1	122	Total FY2	2029-2032		0	Total FY	2033-2036		0

Pennsylvania - Highway Program (Status: TIP)

Chester

MPMS# 113307 US 1 Expressway Reconstruction: PA/MD Line to PA 472

LIMITS: PA/MD Line to PA 472 Est Let Date: 8/15/2027

NHPP: **IMPROVEMENT** Roadway Rehabilitation MRPID:3

MUNICIPALITIES: East Nottingham Township; Lower Oxford Township; West Nottingha FC: AQ Code:S10 PLAN CENTER:

IPD:

PROJECT MANAGER: EE/M. Holva **CMP**: Minor SOV Capacity CMP Subcorridor(s): 5A

The project consists of pavement rehabilitation and reconstruction; guiderail upgrades; vertical and lateral clearance compliance corrections of overhead structures; and interchange improvements such as length of acceleration and deceleration lanes and loop ramp radii. Interchanges included in the work are at Sylmar Road, Ridge Road, and PA 272. See also MPMS #14580, #14581, and #113312.

						TIP Progr	am Yea	rs (\$ 000	0)				
<u>Phase</u>	<u>Fund</u>	FY2025	FY2026	FY2027	FY2028	FY2029	FY2030	FY2031	FY2032	FY2033	FY2034	FY2035	FY2036
FD	NHPP	5,304											
ROW	581		1,311										
UTL	STP								261				
UTL	581								65				
CON	STP			1,663									
CON	581			416									
CON	STU				2,663								
CON	STP				2,748								
CON	581				1,353								
CON	STP					2,663							
CON	581					666							
CON	STP						7,915						
CON	581						1,979						
CON	STP							8,663					
CON	581							2,166					
CON	STP								13,663				
CON	581								3,416				
CON	STP									6,663			
CON	581									1,666			
CON	STP										6,663		
CON	581										1,666		
CON	STP											6,663	
CON	581											1,666	
CON	STP												6,663
CON	581												1,666
		5,304	1,311	2,079	6,764	3,329	9,894	10,829	17,405	8,329	8,329	8,329	8,329
		Total FY2	2025-2028	15,4	158	Total FY2	2029-2032	41,4	457	Total FY	2033-2036	33,3	316

Pennsylvania - Highway Program (Status: TIP)

Chester

MPMS# 113312 US 1 Expressway Reconstruction: PA 41 to Schoolhouse Road

LIMITS: PA 41 to Schoolhouse Road Est Let Date: 11/4/2027

NHPP: **IMPROVEMENT** Roadway Rehabilitation MRPID:3

MUNICIPALITIES: East Marlborough Township; Kennett Township; London Grove Town AQ Code:S10 PLAN CENTER:

IPD:

PROJECT MANAGER: EE/M. Holva **CMP**: Minor SOV Capacity CMP Subcorridor(s): 5A, 17A

The project consists of pavement rehabilitation and reconstruction; guiderail upgrades; vertical and lateral clearance compliance corrections of overhead structures; and interchange improvements such as length of acceleration and deceleration lanes and loop ramp radii. Interchanges included in the work are at Newark Road, PA 82, and Baltimore Pike. See also MPMS #14580, #14581, and #113307.

						TIP Progr	am Yea	rs (\$ 000	0)				
<u>Phase</u>	<u>Fund</u>	FY2025	FY2026	FY2027	FY2028	FY2029	FY2030	FY2031	FY2032	FY2033	FY2034	FY2035	FY2036
FD	581	1,853											
FD	581		3,024										
FD	581			1,755									
ROW	581		2,289										
ROW	581			1,000									
ROW	581				3,485								
UTL	581					299							
CON	NHPP				2,274								
CON	581				2,319								
CON	NHPP					7,274							
CON	BOF					3,000							
CON	581					2,319							
CON	NHPP						6,274						
CON	581						1,569						
CON	STU							3,935					
CON	581							984					
CON	NHPP								10,274				
CON	581								2,319				
CON	NHPP									10,274			
CON	581									2,319			
CON	NHPP										10,274		
CON	581										2,319		
CON	NHPP											10,274	
CON	STU											6,339	
CON	581											4,153	
CON	NHPP												15,274
CON	581												3,819
		1,853	5,313	2,755	8,078	12,892	7,843	4,919	12,593	12,593	12,593	20,766	19,093
		Total FY2	2025-2028	17,9	999	Total FY2	2029-2032	38,2	247	Total FY	2033-2036	65,0	045

Pennsylvania - Highway Program (Status: TIP)

Chester

MPMS# 114166 PA 401 & Valley Hill Rd Improvement (Competitive CMAQ)

LIMITS: PA 401 (Conestoga Road) and Valley Hill Road

No Let Date

IMPROVEMENT Intersection/Interchange Improvements

NHPP:

MUNICIPALITIES: Charlestown Township; East Whiteland Township

PLAN CENTER:

AQ Code:R1

FC:

IPD:

PROJECT MANAGER: HNTB/N. Velaga CMP: Minor SOV Capacity

This project involves adding turn lanes with designated left turn phases for PA 401 in Charlestown Township.

						ΓIP Progr	am Yea	rs (\$ 000	0)				
<u>Phase</u>	<u>Fund</u>	FY2025	FY2026	FY2027	FY2028	FY2029	FY2030	FY2031	FY2032	FY2033	FY2034	FY2035	FY2036
CON	CAQ		757										
CON	TOLL												
CON	TOLL												
CON	CAQ			1,365									
		0	757	1,365	0	0	0	0	0	0	0	0	0
		Total FY2	2025-2028	2,	122	Total FY	2029-2032		0	Total FY	2033-2036		0

Pennsylvania - Highway Program (Status: TIP)

Chester

MPMS# 115423 Route 23 Corridor Safety Improvements

Est Let Date: 4/10/2025 LIMITS: From Ridge Road to Whitehorse Road

IMPROVEMENT Intersection/Interchange Improvements NHPP:

FC: MUNICIPALITIES: East Pikeland Township; Phoenixville Borough; Schuylkill Township AQ Code:S6 PLAN CENTER:

IPD:

PROJECT MANAGER: Traff/A. Patel CMP: Not SOV Capacity Adding

The proposed scope of this project include:

- Installation of retroreflective backplates on signals
- · Addition of pedestrian countdown timers and pushbuttons at signalized intersections
- Modification of signal phasing to include a leading pedestrian interval at Rapps Dam Road/Mowere Road intersection
- Installation of a signal at Mason Street intersection
- Installation of intersection warning signage at Second Avenue/Buchanan Street intersection
- Installation of signal ahead signage at the following intersections:
- o Bridge Street/Mellon Street
- o Main Street/Manavon Street
- Eliminate passing lane on eastbound SR 0023 at Kimberton Road intersection

				1	TIP Progr	am Yea	rs (\$ 000	0)				
Phase Fund CON HSIP	<u>FY2025</u> 3,000	FY2026	FY2027	FY2028	FY2029	FY2030	FY2031	FY2032	FY2033	FY2034	FY2035	FY2036
	3,000 Total FY2	0 2025-2028	0 3,0	0	0 Total FY2	0 2029-2032	0	0	0 Total FY	0 '2033-2036	0	0

Pennsylvania - Highway Program (Status: TIP)

Chester

MPMS# 115875 Reese Street Railroad Warning Device New

LIMITS: Between Pine St. and Church St.

No Let Date

IMPROVEMENT Intersection/Interchange Improvements

FC:

NHPP:

MUNICIPALITIES: New Garden Township

AQ Code:S8

IPD:

PLAN CENTER:

PROJECT MANAGER: MAL/M. Lang CMP: Not SOV Capacity Adding

This project is for the installation of railroad warning devices on Reese Street, between Pine St. and Church St. in New Garden Township, Chester County.

					TIP Progr	am Yea	rs (\$ 000	0)				
Phase Fund CON RRX	FY2025 21	FY2026	FY2027	FY2028	FY2029	FY2030	FY2031	FY2032	FY2033	FY2034	FY2035	FY2036
	21 Total FY2	0 2025-2028	0	0	0 Total FY:	0 2029-2032	0	0	0 Total FY	0 2033-2036	0	0

Pennsylvania - Highway Program (Status: TIP)

Chester

Center Street Railroad Warning Device

New

LIMITS: Between Church St. and Willow St.

No Let Date

IMPROVEMENT Intersection/Interchange Improvements

NHPP: FC:

MUNICIPALITIES: New Garden Township

AQ Code:S8

PLAN CENTER:

MPMS# 115876

IPD:

PROJECT MANAGER: MAL/M. Lang CMP: Not SOV Capacity Adding

This project is for the Installation of railroad warning devices on Center Street, in New Garden Township, between Church Street and Willow

					TIP Progr	ram Yea	rs (\$ 000	0)				
Phase Fund CON RRX	<u>FY2025</u> 23	FY2026	FY2027	FY2028	FY2029	FY2030	FY2031	FY2032	FY2033	FY2034	FY2035	FY203
	23 Total FY	0 2025-2028	0	0 23	0 Total FY:	0 2029-2032	0	0	0 Total FY	0 2033-2036	0	0

IPD:

DVRPC FY2025-2028 TIP for PA

Pennsylvania - Highway Program (Status: TIP)

Chester

MPMS# 117999 Thomas Road over Trout Creek (CB #300)

PROJECT MANAGER: TSS/Gannett/A. Harper

LIMITS: Thomas Road No Let Date

IMPROVEMENT Bridge Repair/Replacement NHPP:

MUNICIPALITIES: Tredyffrin Township FC: AQ Code:S19

CMP: Not SOV Capacity Adding

PLAN CENTER:

This project involves rehabilitating or replacing the Bridge at Thomas Road over Trout Creek in Tredyffrin Township (CB #300).

A final alternative for bridge rehabilitation or replacement is determined upon federal National Environmental Policy Act (NEPA) or state Categorical Exclusion clearance.

						TIP Progr	am Yea	rs (\$ 000	0)				
<u>Phase</u>	<u>Fund</u>	FY2025	FY2026	FY2027	FY2028	FY2029	FY2030	FY2031	FY2032	FY2033	FY2034	FY2035	FY2036
FD	183	546											
ROW	183		56										
UTL	183									69			
CON	BRIP									3,820			
CON	183									955			
		546	56	0	0	0	0	0	0	4,844	0	0	0
		Total FY2	2025-2028	,	602	Total FY	2029-2032		0	Total FY	2033-2036	4,8	844

Pennsylvania - Highway Program (Status: TIP)

Chester

MPMS# 118024 US 202 and High Street Interchange

LIMITS: US 202 Oakburne Road to Matlack Street

No Let Date

IMPROVEMENT Intersection/Interchange Improvements

MUNICIPALITIES: West Goshen Township; Westtown Township

NHPP:

FC:

PLAN CENTER: West Gosnen Township; Westtown Township

AQ Code:S2

IPD:

PROJECT MANAGER: TSS/M. Fausto CMP: Minor SOV Capacity

CMP Subcorridor(s): 8A

The scope of the project has three major elements: (1) The addition of one lane inside of the US 202 NB ramp. US 202 NB traffic in the right lane is able to turn onto either ramp lane at the exit. Traffic merging from High Street is stop-controlled; (2) The addition of one lane on the inside of the US 202 SB ramp. The existing center median is converted to an auxiliary merge lane to Old Wilmington Pike so that traffic on SB High Street has more time to merge. The roadway is slightly realigned, but no additional right-of-way is needed; (3) The addition of a left turn lane (40 feet with a 145-foot taper) from EB Matlack Street to NB US 202.

						TIP Progr	am Yea	rs (\$ 000	0)				
<u>Phase</u>	<u>Fund</u>	FY2025	FY2026	FY2027	FY2028	FY2029	FY2030	FY2031	FY2032	FY2033	FY2034	FY2035	FY2036
FD	581	1,591											
ROW	STU		109										
UTL	581				174								
CON	581				1,841								
CON	581					3,091							
CON	581						3,091						
CON	581							1,250					
		1,591	109	0	2,015	3,091	3,091	1,250	0	0	0	0	0
		Total FY2	2025-2028	3,	715	Total FY2	2029-2032	7,4	132	Total FY	2033-2036	;	0

IPD:

DVRPC FY2025-2028 TIP for PA

Pennsylvania - Highway Program (Status: TIP)

Chester

PLAN CENTER:

MPMS# 118025 PA 100 Northbound at Exton Station

LIMITS: PA 100 Northbound No Let Date NHPP: **IMPROVEMENT** Roadway New Capacity MRPID:217

FC: **MUNICIPALITIES:** West Whiteland Township AQ Code:2035M

PROJECT MANAGER: Gannett/P. Valliere **CMP**: Minor SOV Capacity CMP Subcorridor(s): 8B, 8C

The proposed improvements comprise four distinct elements: (1) Addition of a northbound through-lane from Pottstown Pike through the intersection with the US 30 Bypass ramps; (2) Shift the existing travel lanes and the center median to accommodate an additional throughlane, particularly under the Amtrak/SEPTA and Norfolk Southern railroad overpasses; (3) Modifications to Mountain View Drive intersection to retain right-in and right-out access to the Exton Train Station and Courts at Valley View neighborhood; (4) Modifications to Whiteland Woods Boulevard intersection to retain right-in and right-out access.

					,	TIP Progr	am Yea	rs (\$ 000	0)				
<u>Phase</u>	<u>Fund</u>	FY2025	FY2026	FY2027	FY2028	FY2029	FY2030	FY2031	FY2032	FY2033	FY2034	FY2035	FY2036
FD	STU	601											
UTL	581									692			
CON	STP									4,516			
CON	581									1,129			
		601	0	0	0	0	0	0	0	6,337	0	0	0
		Total FY2	2025-2028		601	Total FY2	2029-2032		0	Total FY	2033-2036	6,3	337

Pennsylvania - Highway Program (Status: TIP)

Chester

PLAN CENTER:

MPMS# 118183 Lake Road West Railroad Crossing

LIMITS: Lake Road West Grade Crossing

No Let Date

NHPP:

FC:

IMPROVEMENT Intersection/Interchange Improvements

MUNICIPALITIES: London Grove Township

AQ Code:S8

IPD:

PROJECT MANAGER: MAL/M. Lang CMP: Not SOV Capacity Adding

This project is for the installation of railroad warning devices on Lake Road West, in London Grove Township, Chester County.

					7	ΓIP Progra	m Year	s (\$ 000	0)					
Phase CON CON	Fund TOLL RRX	FY2025	<u>FY2026</u> 300	FY2027	FY2028	FY2029 I	FY2030	FY2031	FY2032	FY2033	FY2034	FY2035	FY203	<u>6</u>
		0 Total FY20	300 025-2028	0	0	0 Total FY20	0 29-2032	0	0	0 Total FY	0 2033-2036	0	0	0

Pennsylvania - Highway Program (Status: TIP)

Chester

MPMS# 118184 Lake Road East Railroad Crossing

New

LIMITS: Lake Road East Grade Crossing

IMPROVEMENT Intersection/Interchange Improvements

NHPP:

No Let Date

MUNICIPALITIES: London Grove Township

FC: AQ Code:S8

PLAN CENTER:

IPD:

PROJECT MANAGER: MAL/M. Lang CMP: Not SOV Capacity Adding

This project is for the installation of railroad warning devices on Lake Road East, in London Grove Township, Chester County.

						TIP Progr	am Yea	rs (\$ 000	0)				
Phase CON CON	Fund RRX TOLL	FY2025	FY2026 300	FY2027	FY2028	FY2029	FY2030	FY2031	FY2032	FY2033	FY2034	FY2035	FY2036
		0 Total FY2	300 2025-2028	0	0 300	0 Total FY2	0 2029-2032	0	0	0 Total FY	0 2033-2036	0	0

Pennsylvania - Highway Program (Status: TIP)

Chester

MPMS# 118185 Woodland Avenue Xing

LIMITS: Woodland Avenue West Grove Borough

No Let Date

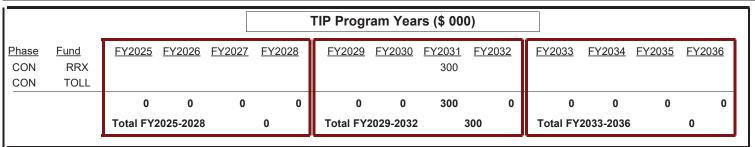
IMPROVEMENT Intersection/Interchange Improvements NHPP:

MUNICIPALITIES: West Grove Borough FC: AQ Code:S8

PLAN CENTER: IPD:

PROJECT MANAGER: MAL/M. Lang CMP: Not SOV Capacity Adding

This project is for the installation of railroad warning devices on Woodland Ave, in Westgrove Borough, Chester County.



Pennsylvania - Highway Program (Status: TIP)

Chester

MPMS# 118186 Kimble Road Xing

LIMITS: Kimble Road in Lower Oxford Township

No Let Date

IMPROVEMENT Intersection/Interchange Improvements

MUNICIPALITIES: Lower Oxford Township FC: AQ Code:S8

NHPP:

PLAN CENTER:

IPD:

PROJECT MANAGER: MAL/M. Lang CMP: Not SOV Capacity Adding

This project is for the installation of railroad warning devices on Kimble Road, in Lower Oxford Township, Chester County.

						TIP Progr	am Yea	rs (\$ 000	0)				
Phase CON CON	<u>Fund</u> RRX TOLL	FY2025	FY2026	FY2027	FY2028	FY2029	<u>FY2030</u> 305	FY2031	FY2032	FY2033	FY2034	FY2035	FY2036
		0 Total FY20	0)25-2028	0	0	0 Total FY2	305 029-2032	0	0 305	0 Total FY	0 2033-2036	0	0

Pennsylvania - Highway Program (Status: TIP)

Chester

MPMS# 118188 Mt. Pleasant Grade Xing

LIMITS: Mt. Pleasant Road in Ofxofd Borough

No Let Date

IMPROVEMENT Intersection/Interchange Improvements NHPP:

MUNICIPALITIES: Oxford Borough FC: AQ Code:S8

PLAN CENTER:

IPD:

PROJECT MANAGER: MAL/M. Lang

CMP: Not SOV Capacity Adding

This project is for the installation of railroad warning devices on Mt. Pleasant Road, in Oxford Borough, Chester County.

						TIP Progi	ram Yea	rs (\$ 000	0)				
Phase CON CON	Fund RRX TOLL	FY2025	FY2026	FY2027	FY2028	FY2029	FY2030 315	FY2031	FY2032	FY2033	FY2034	FY2035	FY2036
		0 Total FY2	0 025-2028	0	0	0 Total FY	315 2029-2032	0	0 315	0 Total FY	0 2033-2036	0	0

Pennsylvania - Highway Program (Status: TIP)

Chester

MPMS# 118189

Crowl Toot Road Railroad Xing

LIMITS: Crowl Toot Road in Lower Oxford Township

No Let Date

IMPROVEMENT Intersection/Interchange Improvements

FC: AQ Code:S8

MUNICIPALITIES: Lower Oxford Township

....

PLAN CENTER:

NHPP:

PROJECT MANAGER: MAL/M. Lang CMP: Not SOV Capacity Adding

IPD:

This project is for the installation of railroad warning devices on Crowl Toot Road, in Lower Oxford Township, Chester County.

						TIP Progr	am Yea	rs (\$ 000	0)				
Phase CON CON	Fund RRX TOLL	<u>FY2025</u> 315	FY2026	FY2027	FY2028	FY2029	FY2030	FY2031	FY2032	FY2033	FY2034	FY2035	FY2036
		315 Total FY2	0 025-2028	0	0 315	0 Total FY	0 2029-2032	0	0	0 Total FY	0 2033-2036	0	0

Pennsylvania - Highway Program (Status: TIP)

Chester

MPMS# 118552 Harvey's Bridge Road over West Bridge Brandywine Creek (CB#92)

LIMITS: Newlin Township No Let Date

IMPROVEMENT Bridge Repair/Replacement NHPP:

MUNICIPALITIES: Newlin Township FC: AQ Code:2035M

PLAN CENTER: IPD:

PROJECT MANAGER: TSS/Gannett/A. Harper CMP: Not SOV Capacity Adding

This project will rehab or replace a bridge. Chester County Bridge #92 is a three-span, single lane, reinforced concrete through girder bridge supported by concrete abutments. Constructed in 1926, the bridge is weight restricted at 8 Tons. It is rated in poor condition due to advanced scour at the piers and is coded as Scour Critical Category B, requiring monitoring on a 12-hour interval during heavy rain of 2 or more in a 24-hour period. The concrete deck and girders are spalled with exposed and corroded steel reinforcement.

Harveys Bridge spans between two T intersections and constricts approaching two-lane, two-way traffic to one lane, resulting in a severely reduced Deck Geometry rating of 2- Basically intolerable condition requiring high priority of replacement, an indication of the bridges inability to meet current safety criteria.

The bridge provides the only crossing of a 3.5 mile stretch of the W. Branch of Brandywine Creek between PA State Route 162, Embreeville Road, and Strasburg Road in Newlin Township. Because of its limited load carrying capacity, routine services to local residents are restricted and fire response times are increased, presenting increased risk of property damage and injury for local residents. Harveys Bridge has experienced numerous overloads following closure of the PA Route 162 bridge due to damage sustained during Tropical Storm Ida.

	TIP Program Years (\$ 000)														
<u>Phase</u>	<u>Fund</u>	FY2025	FY2026	FY2027	FY2028	FY2029	FY2030	FY2031	FY2032	FY2033	FY2034	FY2035	FY2036		
FD	BOF	820													
ROW	BOF		225												
UTL	BOF									208					
CON	BOF									9,344					
		820	225	0	0	0	0	0	0	9,552	0	0	0		
		Total FY2025-2028		1,045		Total FY2029-2032 0		0	Total FY2033-2036			552			

Pennsylvania - Highway Program (Status: TIP)

Chester

MPMS# 119160 SR 322 IDA Slope Failure

Est Let Date: 11/2/2023 LIMITS: West Goshen Township, Chester County

NHPP: IMPROVEMENT Roadway Rehabilitation

FC: **MUNICIPALITIES:** West Goshen Township AQ Code:X13

PLAN CENTER:

IPD: PROJECT MANAGER: HNTB/N. Velaga CMP:

						TIP Progra	am Yea	rs (\$ 000	0)					
<u>Phase</u>	<u>Fund</u>	FY2025	FY2026	FY2027	FY2028	FY2029	FY2030	FY2031	FY2032	FY2033	FY2034	FY2035	FY203	36
CON	FFL	100												
CON	581	25												
		125	0	0	0	0	0	0	0	0	0	0		0
		Total FY2025-2028			125		Total FY2029-2032 0			Total FY2033-2036 0				

Pennsylvania - Highway Program (Status: TIP)

LIMITS:

Chester
MPMS# 119786 Unionville Road Grade Xing
New

IMPROVEMENT Intersection/Interchange Improvements

NHPP:

MUNICIPALITIES: Pocopson Township FC: AQ Code:S8

PLAN CENTER:

IPD:

No Let Date

PROJECT MANAGER: MAL/M. Lang CMP: Not SOV Capacity Adding

Installation of new railroad warning devices on PA-842 in Pocopson Township.

	TIP Program Years (\$ 000)														
Phase CON CON	Fund RRX TOLL	<u>FY2025</u> 397	FY2026	FY2027	FY2028	FY2029	FY2030	FY2031	FY2032	FY2033	FY2034	FY2035	FY2036		
		397 Total FY2	0 2025-2028	0	0 397	0 Total FY	0 2029-2032	0	0	0 Total FY	0 2033-2036	0	0		

Pennsylvania - Highway Program (Status: TIP)

Chester

MPMS# 120062 Bondsville Road Retaining Wall

LIMITS: **IMPROVEMENT** Roadway Rehabilitation

NHPP:

MUNICIPALITIES: East Brandywine Township

FC: AQ Code:X13

PLAN CENTER:

IPD:

No Let Date

PROJECT MANAGER: N/A

CMP:

Bondsville Road between North Bailey Rd and Fisherville Road in East Brandywine Township is a heavily traveled corridor that connects Thorndale and Guthriesville. The embankment that supports Bondsville Road is being undermined by stream scour and there is potential for a sudden slope failure that will require the closure of the roadway and detouring over 1700 trips a day. This project will eliminate the risk of slope failure and safety concerns adjacent to Bondsville Road along Beaver Creek during major storm events. The streambank erosion and slope instability at Bondsville Road parallel to Beaver Creek has created a near vertical cut of approximately 30 feet for the length of approximately 150 feet. The 1993 aerial imaginary indicated the stream bank was about 55 feet from the edge of the road which has now undermined as close as 6 feet horizontally from the edge of road. There is no shoulder along the travel way. It is anticipated that this project will include stream restoration & realignment of Beaver Creek with a slope stabilization mechanism including a retaining wall structure to improve resilience.

	TIP Program Years (\$ 000)														
Phase Fund PE PRTCT	<u>FY2025</u> 650	FY2026	FY2027	FY2028	FY2029	FY2030	FY2031	FY2032	FY2033	FY2034	FY2035	FY2036			
	650 0 Total FY2025-2028		0 65	0 50	0 Total FY2	0 2029-2032	0	0	0 Total FY	0 2033-2036	0	0			

IPD:

DVRPC FY2025-2028 TIP for PA

Pennsylvania - Highway Program (Status: TIP)

Chester

LIMITS: No Let Date

FC:

IMPROVEMENT Roadway New Capacity

NHPP:

MUNICIPALITIES: East Whiteland Township

PLAN CENTER:

PROJECT MANAGER: E. Reagle CMP:

Widen Rt 30 to provide an eastbound right-turn lane & bike lane at the PA 352 intersection, install sidewalks, curb ramps, driveway aprons, bus pad, retaining walls, drainage facilities, signal modifications, & parking lot adjustments.

	TIP Program Years (\$ 000)														
Phase CON	Fund e581	FY2025 1,500	FY2026	FY2027	FY2028	FY2029	FY2030	FY2031	FY2032	FY2033	FY2034	FY2035	FY2036		
CON	e581	1,500	1,500												
		1,500	1,500	0	0	0	0	0	0	0	0	0	(
		Total FY2025-2028		3,0	3,000		Total FY2029-2032		0		Total FY2033-2036		0		

Pennsylvania - Highway Program (Status: TIP)

Chester

MPMS# 120278 Marshallton-Thorndale and Poorhouse Road Roundabout

LIMITS:

No Let Date

IMPROVEMENT Intersection/Interchange Improvements NHPP:

MUNICIPALITIES: West Bradford Township FC: AQ Code:2035M

PLAN CENTER: IPD:

PROJECT MANAGER: C. Suhoskey CMP:

Conversion of Marshallton-Thorndale & Poorhouse Road signalized intersection to a modern roundabout

<u>Phase</u>	<u>Fund</u>	FY2025	FY2026	FY2027	FY2028	FY2029	FY2030	FY2031	FY2032	FY2033	FY2034	FY2035	FY2036
PE	411	20											
PE	LOC	30											
FD	411	77											
FD	LOC	60											
ROW	411	208											
ROW	LOC	111											
UTL	411		160										
UTL	LOC		90										
CON	411		1,510										
CON	LOC		984										
		506	2,744	0	0	0	0	0	0	0	0	0	0
		Total FY2	2025-2028	3,2	250	Total FY2	2029-2032		0	Total FY	2033-2036		0

Pennsylvania - Highway Program (Status: TIP)

Chester

MPMS# 120957 North Caln Rd/Olive St and Lincoln Hwy

New

LIMITS: North Caln Rd/Olive Streett and Lincoln Highway

No Let Date

IMPROVEMENT Intersection/Interchange Improvements

FC:

MUNICIPALITIES: Caln Township

AQ Code:R1

PLAN CENTER:

AQ Code.N1

NHPP:

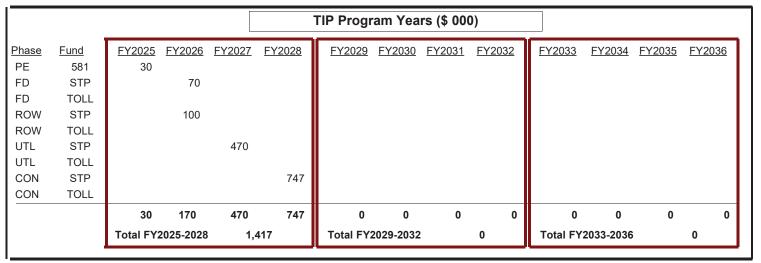
IPD:

PROJECT MANAGER:

CMP: Minor SOV Capacity

CMP Subcorridor(s): 7E, 7F

A previous study conducted by Caln Township have recommended realigning North Caln and Olive Street, as well as potentially prohibiting the northbound Olive Street left-turn movement, and to optimize traffic signal timing and phasing.



Total For	2025 2026	2027 2028	2025-2028	2029-2032	2033-2036
Chester	\$156,478 \$84,600	\$94,649 \$128,943	\$464,670	\$663,259	\$665,980